South Dakota Airport Zoning

Briefing for South Dakota Airports Conference April 11, 2024



Project Approach

- > Portray what areas need protection (Height)
- > Portray what jurisdictions correspond with the areas to protect
- > Summarize Enacted Zoning or Procedures





Responses

- > 69 Public Use Airports
- Outreach and Research on 69 airports, 59 South Dakota Counties, 5 other Counties, and 72 cities
- Responses for Height, Land Use, and Noise Zoning
- > What is Airport Zoning?





Responses (Height)

	Cit	ies	Cou	nties
Zoning	14	20.3%	5	7.8%
Partial Zoning	-	-	3	4.7%
Limited Zoning	-	-	1	1.6%
Admin Procedure	3	4.3%	-	
None	41	59.4%	30	46.9%
No Zoning*	11	15.9%	25	39.1%

^{*} Comprehensive Plan Required per SDCL § 11-4-3 and §11-2-12





Responses (Land Use and Noise)

	Land Use		Noise	
	Cities	Counties	Cities	Counties
Zoning	7	2	2	3
Partial Zoning	-	1	-	-
Limited Zoning	3	-	-	-
Admin Procedure	1	-	-	-
No Zoning*	47	41	56	41

^{*} Comprehensive Plan Required per SDCL § 11-4-3 and § 11-2-12





Report Materials

- > Report
- > Airport Summaries
 - Narrative with Action Options, Map
- Appendices
 - ➤ Airport Design/Land Use Compatibility
 - **>** Part 77
 - > OE/AAA
 - > South Dakota Zoning
 - Disclosure Statements





Report Materials

- Project Approach
- > FAR Part 77
 - > Obstruction Evaluation/Airport Airspace Analysis (OE/AAA)
- Other Surfaces
- Land Use Compatibility
 - > Runway Protection Zones, Accident Potential Zones, Wildlife, Quiet Enjoyment
- Action Steps
 - > Resources, OE/AAA Notifications
 - > Ownership, Zoning
 - > Permitting, Disclosures



Jurisdictions that have enacted zoning are indicated on the map on the reverse showing **Green** for areas that have height zoning controls and **Yellow** for areas that have partial height zoning controls or administrative procedures. Any areas without a green or yellow hatching have no zoning controls or administrative procedures. Airport property, which is outlined in Red, is considered to have sufficient land use and height control. Priority should be made to have protections for existing and future Part 77 approach surfaces.

Airport Protection Options

FAR Part 77 Protection with Obstruction Evaluation /Airport Airspace Analysis (OE/AAA) – this is a federal requirement. Area planning and zoning officials should be educated about the requirement to process any potential obstructions through OE/AAA. See Appendix C and D

Building Permitting – incorporate OE/AAA review in the building permitting process to evaluate obstructions.

Zoning – implement an overlay district for the areas surrounding the airport to protect for obstruction height and to ensure compatible land use. Zoning controls may involve more than one jurisdiction. Therefore, coordination, consultation, cooperation, and codification is often required between the respective cities, counties, and Tribes. See Airport Zoning section of Appendix B

Disclosures – A step that can be taken in real estate transactions to disclose to residences or lodging facilities near the airport about the existence of the airport. See Appendix F.

Covenants / Deed Restrictions – covenants or deed restrictions can be enacted for land areas surrounding the airport. See Appendix F.

South Dakota – Public Use Airports – 2024 Zoning Review		
Airport	Canton Municipal (7G9)	
Sponsor	City of Canton	
City	Canton	
SD SASP Airport Role	Small GA	
Latest Approved ALP	September 2003	

	Existing	Future
Runways	18/36	18/36
Airport Reference Code	B-I-VIS	B-I-VIS
Lowest Visibility Minimums	Visual	Visual





Jurisdictions within the Existing/Future FAR Part 77 Surfaces		
City(s) Canton		
County(s)	Lincoln, Lyon (IA)	
Reservation	-	
Planning District	South Eastern Council of Governments	

Zoning Enacted by Jurisdiction				
Jurisdiction	Height	Land Use	Noise	
Canton (City)	Chap 11.16	None	None	
Lincoln (County)	Sec 154.253	None	None	
Lyon IA (County)	2012 Zoning Ordinance	None	None	

South Dakota – Public Use Airports – 2024 Zoning Review		
Airport	Pine Ridge (IEN)	
Sponsor	Oglala Sioux Tribe	
City	Pine Ridge	
SD SASP Airport Role	Small GA	
Latest Approved ALP	February 2015	

	Existing	Future
Runways	12/30	12/30 & 18/36
Airport Reference Code	B-I-5000	B-II-5000
Lowest Visibility Minimums	1 Mile NPI	1 Mile NPI





Jurisdictions within the Existing/Future FAR Part 77 Surfaces		
City(s)	Pine Ridge	
County(s)	Ogalala Lakota, Sheridan (NE)	
Reservation	Pine Ridge	
Planning District	Black Hills Council & Central South Dakota Enhancement District	

Zoning Enacted by Jurisdiction			
Jurisdiction	Height	Land Use	Noise
Pine Ridge (City)		No Zoning	
Ogalala Lakota (County)		No Zoning	
Sheridan NE (County)	None	None	None
Pine Ridge (Resv)		No Zoning	

South Dakota – Public Use Airports – 2024 Zoning Review			
Airport	Rapid City Regional (RAP)		
Sponsor	City of Rapid City		
City	Rapid City		
SD SASP Airport Role	Commercial Service		
Latest Approved ALP	March 2018		
	Existing Future		
Runways	14/32 & 5/23	14/32 & 5/23	
Airport Reference Code	C-III-2400	C-III-2400	
Lowest Visibility Minimums	1/2 Mile PI	1/2 Mile PI	





Jurisdictions within the Existing/Future FAR Part 77 Surfaces		
City(s)	Rapid City, Box Elder	
County(s)	Pennington, Meade	
Reservation	-	
Planning District	Black Hills Council of Local Governments	

Zoning Enacted by Jurisdiction						
Jurisdiction	Height	Land Use	Noise			
Rapid City (City)	Chap 17-58.070 et seq	None	None			
Box Elder (City)	Chap 153.101 et seq	Chap 153.101 et seq	Chap 153.101 et seq			
	(only Elllsworth AFB)	(only Elllsworth AFB)	(only Elllsworth AFB)			
Pennington (County)	Sec 301	None	None			
Meade (County)		No Zoning				

South Dakota – Public Use Airports – 2024 Zoning Review				
Airport	Chan Gurney Municipal (YKN)			
Sponsor	City of Yankton			
City	Yankton			
SD SASP Airport Role	Large GA			
Latest Approved ALP	February 2014			

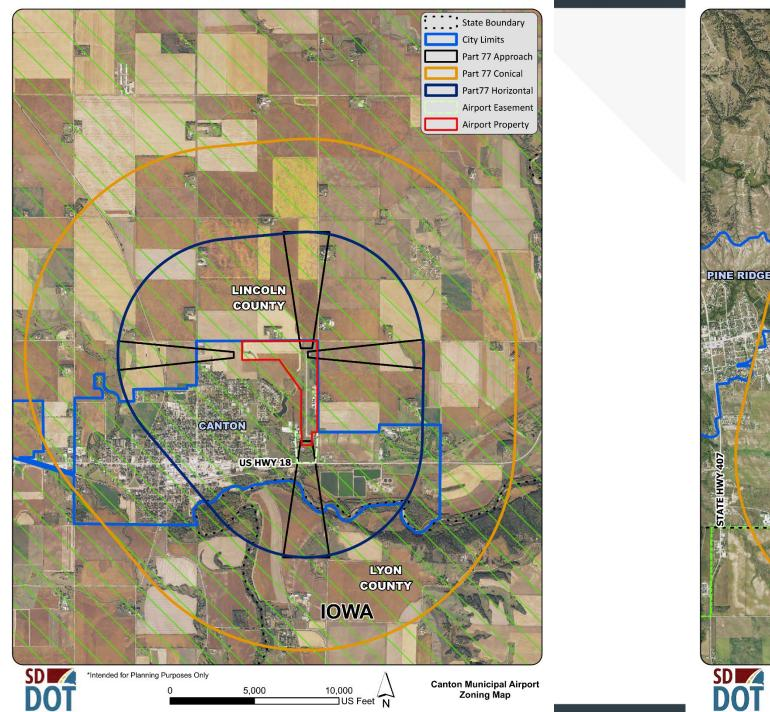
	Existing	Future
Runways	13/31 & 2/20	13/31 & 2/20
Airport Reference Code	B-II-2400	B-II-2400
Lowest Visibility Minimums	1/2 Mile PI	1/2 Mile Pl

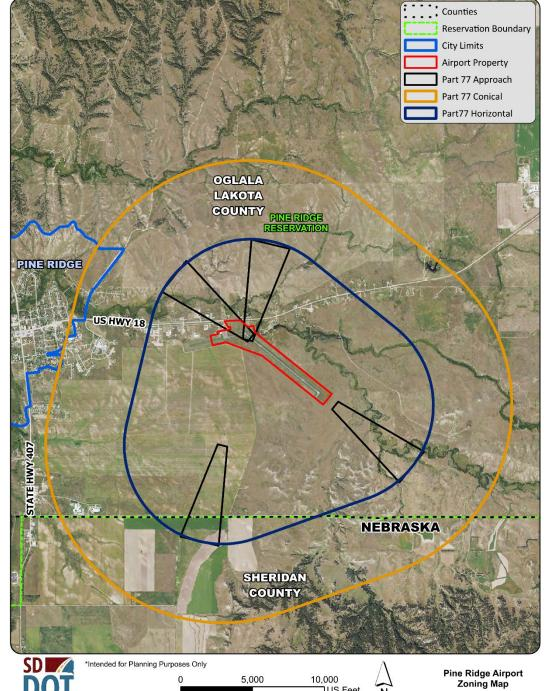




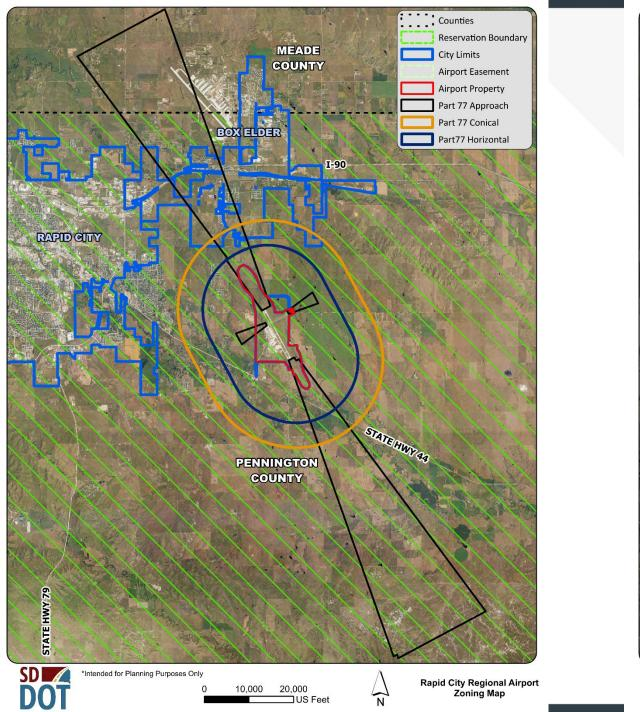
Jurisdictions within the Existing/Future FAR Part 77 Surfaces			
City(s)	Yankton		
County(s)	Yankton, Cedar (NE)		
Reservation	-		
Planning District	Planning & Development District III		

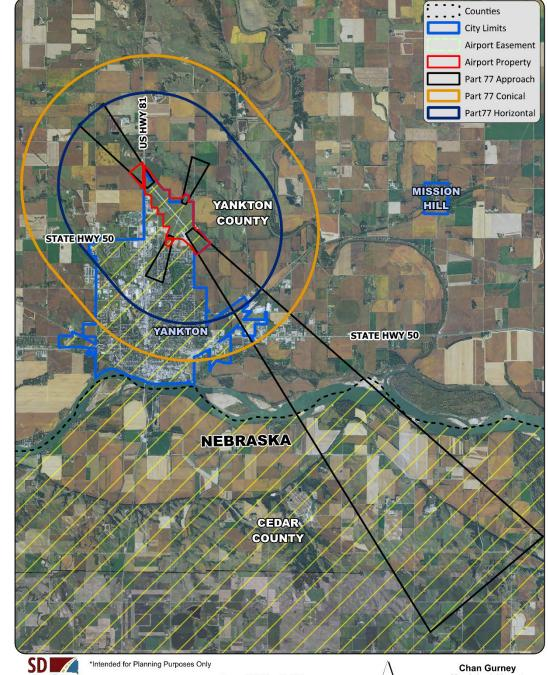
Zoning Enacted by Jurisdiction					
Jurisdiction	Height	Land Use	Noise		
Yankton (City)	OE/AAA Procedure	Administrative Procedure with Disclosure	None		
Yankton (County)	None	None	None		
Cedar NE (County)	Res 0009 (Wind/Met Only)	None	None		





US Feet







5,000 10,000 US Feet Chan Gurney Municipal Airport Zoning Map

Conclusions

- > OE/AAA
 - Good Tool required by Federal Law but Notification Only
- > SD Statutes on Zoning
 - > Only requires height protection for Airport Sponsor
 - > Knox County NE (good example of height zoning county wide newly enacted)
 - Many Cities and Counties have no zoning (Comprehensive Plan required)
- > Communication is key between airports and surrounding jurisdictions





Questions/Comments

Kent Penney, A.A.E. AICP Aviation Planner

kent.penney@kljeng.com

605.939.9535 m

605.872.5005 o

